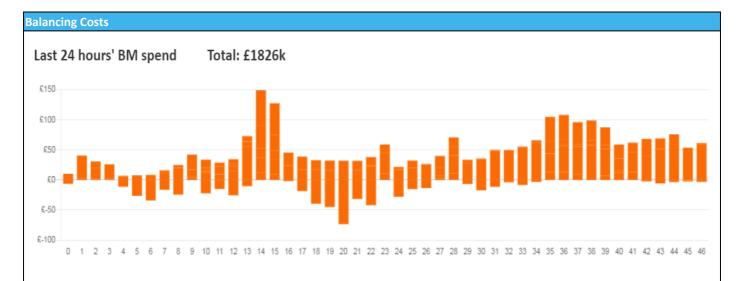
National Electricity Transmission System Status Report



National Electricity Transmission System Status Report Tuesday 07 March 2023

Today's High Level Risk Status Forecast for the next 24h			
General Status		Voltage	
Demand		System Inertia	
System Margins		Weather	
Generation		Transmission	
Active Constraints			
System Warning		EMN issued for evening peak today (18:30)	

Today's Minimum De-Rated Margin	2794 (SP 39)	
Current BMILL proof Loss Disk	Generation	1300 MW
Current BMU Largest Loss Risk	Demand	850 MW

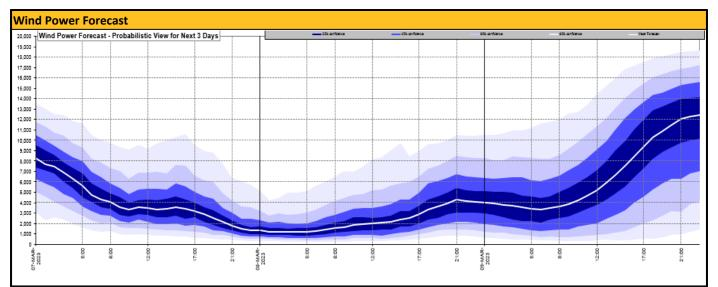


Yesterday's Market Summary		
Cash Out Price (Max)	£240 (SP 45)	
Cash Out Price (Min)	£96,86 (SP 21 & 26)	
Peak Demand Yesterday	43,975 MW	
Minimum Demand	35,460 MW	

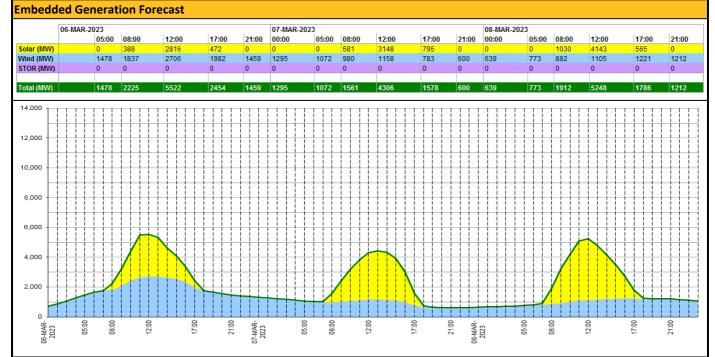
Interconnector

Net Transf	for Ca	nacity	$(\Lambda \Lambda)$
IVEL HAIIS		pacity	

Net transfer capacity (mws)			
Today	Import	Export	Remarks
Netherlands (BritNed)	1100	1133	Fully Available
France (IFA)	2000	2000	Fully Available
Belgium (Nemo)	1000	1000	Fully Available
Ireland (EWIC)	500	530	Fully Available
France (ElecLink)	1014	1014	Fully Available
Northern Ireland (MOYLE)	500	500	Fully Available
Norway (NSL)	1400	1400	Fully Available
France (IFA2)	1014	1014	Fully Available



Expected embedded generation (MWs)



Weather	Source	Commentary
Latest forecast (Summary)	<u>SEPA</u>	Today: A band of rain and sleet, with perhaps a little snow in places, will slowly clear from southern England. Sunny spells elsewhere but also snow and hail showers, these frequent and heavy across northern Scotland. Feeling cold for all.
	Tonight: Cloudy across the far south with the risk of some sleet and snow. Further snow and hail showers affecting northern coasts. Clear elsewhere with a widespread frost, severe in places.	
General Weather Concerns e.g. wind, rain, snow, flooding, GB Weather Warnings	Met Office Weather Warnings SEPA Natural Resources Wales	UK Weather Warnings Yellow warning of snow and ice Areas affected: Northern Ireland Started at: 21:00 GMT on Mon 6 MarchEnds: 10:00 GMT on Tue 7 March Snow showers and icy patches likely to cause some travel disruption. - Some roads and railways likely to be affected with longer journey times by road, bus and train services - Some injuries from slips and falls on icy surfaces - Probably some icy patches on some untreated roads, pavements and cycle paths

Weather	Source	Commentary
		Yellow warning of snow and ice
		Areas affected: East Midlands East of England London & South East England South
		West England Wales West Midlands
		Started at: 21:00 GMT on Mon 6 MarchEnds: 10:00 GMT on Tue 7 March
		Ice and some snow leading to difficult travel conditions in places.
		- Some roads and railways likely to be affected with longer journey times by road, bus
		and train services - Some injuries from slips and falls on icy surfaces
		- Probably some icy patches on some untreated roads, pavements and cycle paths
		r robusty some ny patenes on some uniferred robus, pavements una cycle paths
		Yellow warning of snow and ice
		Areas affected: Central, Tayside & Fife East Midlands Grampian Highlands & Eilean
		Siar North East England Orkney & Shetland SW Scotland, Lothian Borders
		Strathclyde Yorkshire & Humber
		Started at: 00:00 GMT on Tue 7 MarchEnds: 10:00 GMT on Wed 8 March
		Frequent snow showers will continue, causing further disruption in places.
		 There is a small chance of travel delays on roads with some stranded vehicles and passengers, along with delayed or cancelled rail and air travel
		- There is a slight chance that some rural communities could become cut off
		- A small chance of injuries from slips and falls on icy surfaces
		- There is a small chance that power cuts will occur and other services, such as mobile
		phone coverage, may be affected
		Yellow warning of snow
		Areas affected: London & South East England South West England Wales West
		Midlands
		Starts: 00:00 GMT on Wed 8 MarchEnds: 23:59 GMT on Wed 8 March
		A period of snow is likely to cause some travel disruption during Wednesday. - There is a small chance of travel delays on roads with some stranded vehicles and
		passengers, along with delayed or cancelled rail and air travel
		- There is a slight chance that some rural communities could become cut off
		- There is a small chance that power cuts will occur and other services, such as mobile
		phone coverage, may be affected
		- A small chance of injuries from slips and falls on icy surfaces
		- There is a slight chance that bus and train services may be delayed or cancelled, with
		some road closures and longer journey times
		Yellow warning of snow
		Areas affected: Central, Tayside & Fife East Midlands Grampian Highlands & Eilean Siar North East England North West England Northern Ireland SW Scotland,
		Lothian Borders Strathclyde Wales West Midlands Yorkshire & Humber
		Starts: 03:00 GMT on Thu 9 MarchEnds: 18:00 GMT on Fri 10 March
		Heavy snow has the potential to cause significant disruption on Thursday and Friday.
		- There is a small chance that long delays and cancellations on bus, rail and air travel
		could occur
		- There is a slight chance that roads may become blocked by deep snow, with many
		stranded vehicles and passengers
		 There is a small chance that communities could be cut off for several days There is a small chance that long interruptions to power supplies and other services,
		such as gas, water, telephone and mobile phone coverage, may occur
		Flood Warnings
		0 flood warnings and 0 flood alerts issued for England.
		0 flood warnings and 0 flood alerts issued for Scotland.
		0 flood warnings and 0 flood alerts issued for Wales.

Contains public sector information licensed under the Open Government Licence v1.0

nationalgridESO

Further Information		
BM Reports	https://www.bmreports.com	
System Balancing Reports	https://www.nationalgrideso.com/balancing-data/system-balancing-reports	
Forecast Volumes and Costs	https://www.nationalgrideso.com/balancing-data/forecast-volumes-and-costs	
NGESO Insights	https://www.nationalgrideso.com/insights	