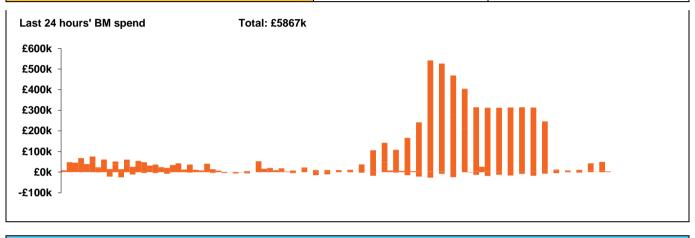
National Electricity Transmission System Status Report



National Electricity Transmission System Status Report Wednesday 13 January 2021

Today's High Level Risk Status Forecast for the next 24h			
General Status		Voltage	
Demand		System Inertia	
System Margins		Weather	
Generation		Transmission	
Active Constraints			

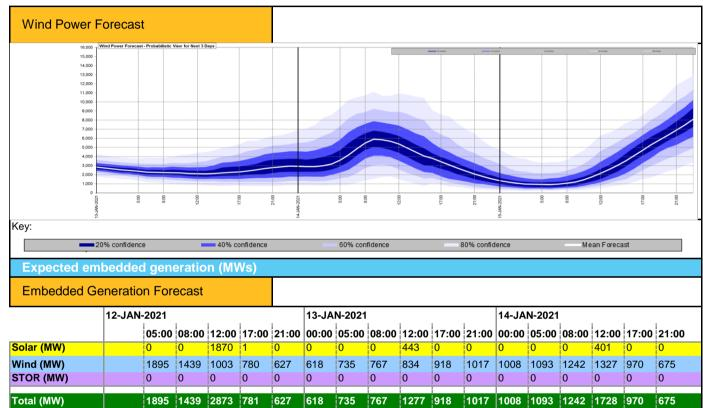
Today's Minimum De-Rated Margin	-1518 (SP 35)	
System Warnings	EMN for 13/1/21 DP issued @ 16:30hrs 12/01/21, Review at 11:00hrs	
Current BMU Largest Loss Risk	Generation	1260 MW
	Demand	560 MW

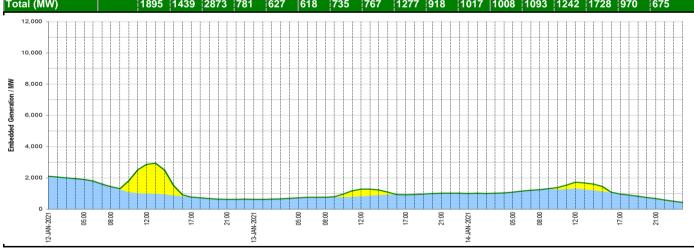


Yesterday's Market Summary	
Cash out price (Max)	£995.00/MWh (SP 36)
Cash Out Price (Min)	£0.00/MWh (SP 16)
Peak Demand Yesterday	45184MW

nationalgridESO UNRESTRICTED

Interconnectors Net Transfer Capacity (MWs)			
Today	Import	Export	
Netherlands (BritNed)	0	0	Not available
France (IFA)	2000	2000	Fully available
France (IFA2)	0	0	Commissioning
Belgium (Nemo)	1020	1020	Fully available
Ireland (EWIC)	500	530	Fully available
Northern Ireland (MOYLE)	500	500	Fully available





Weather	Source	Commentary
Latest forecast (Summary)	Met Office SEPA Natural Resources Wales	Today: Band of rain moves east bringing a risk of sleet, snow and ice to parts of northern England and Scotland, while clearing central and southwest England and Wales during the morning
		Tonight: Rain, sleet and snow in north and east of the UK, with some heavier falls of snow over hills in north. Rain turning heavy, across west Wales and northwest England.
General Weather Concerns	Met Office Weather Warnings	Weather Warnings:
e.g. wind, rain, snow, flooding, GB Weather Warnings	SEPA Natural Resources Wales	Yellow warning of rain Areas affected: Northern Ireland ACTIVE Started at: 03:00 GMT on Wed 13 January Ends: 03:00 GMT on Thu 14 January Heavy rain is expected to affect Northern Ireland, bringing some transport disruption. - Spray and flooding on roads probably making journey times longer
		 Bus and train services probably affected with journey times taking longer Flooding of a few homes and businesses is possible Yellow warning of snow Areas affected: Central, Tayside & Fife East Midlands Grampian Highlands & Eilean Siar North East England North West England SW Scotland, Lothian Borders Strathclyde Yorkshire &
		Humber Starts: 08:00 GMT on Wed 13 January Ends: 21:00 GMT on Thu 14 January Heavy snow may affect parts of the warning area, with possible significant travel disruption. - Possible travel delays on roads stranding some vehicles and passengers, especially across higher routes, with potential for road closures. - Possible delays or cancellations to rail and air travel - Power cuts may occur and other services, such as mobile phone coverage, may be affected - Untreated pavements and cycle paths might be dangerous or even impassable, posing a greater risk of injuries and accidents.
		Yellow warning of ice Areas affected: Central, Tayside & Fife East Midlands Grampian Highlands & Eilean Siar North East England North West England SW Scotland, Lothian Borders Strathclyde Yorkshire & Humber
		Starts: 08:00 GMT on Wed 13 January Ends: 21:00 GMT on Thu 14 January Heavy snow may affect parts of the warning area, with possible significant travel disruption. - Possible travel delays on roads stranding some vehicles and passengers, especially across higher routes, with potential for road closures. - Possible delays or cancellations to rail and air travel - Power cuts may occur and other services, such as mobile phone coverage, may be affected - Untreated pavements and cycle paths might be dangerous or even impassable, posing a greater risk of injuries and accidents.
		UK Flood Warnings:
		3 Flood Warnings issued for England.
		0 Flood Warning issued for Scotland.
		0 Flood Warnings issued for Wales.

Contains public sector information licensed under the Open Government Licence v1.0

Further Information	
BM Reports	https://www.bmreports.com
System Balancing Reports	https://www.nationalgrideso.com/balancing-data/system-balancing-reports
Forecast Volumes and Costs	https://www.nationalgrideso.com/balancing-data/forecast-volumes-and-costs
NGESO Insights	https://www.nationalgrideso.com/insights