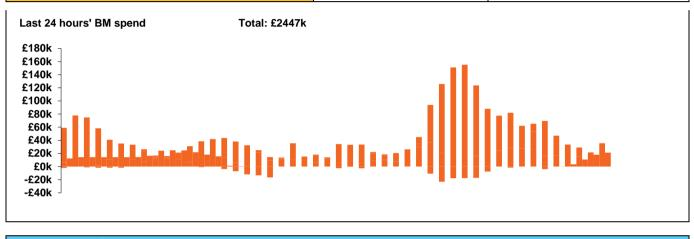
National Electricity Transmission System Status Report



National Electricity Transmission System Status Report Wednesday 30 December 2020

Today's High Level Risk Status Forecast for the next 24h			
General Status		Voltage	
Demand		System Inertia	
System Margins		Weather	
Generation		Transmission	
Active Constraints			

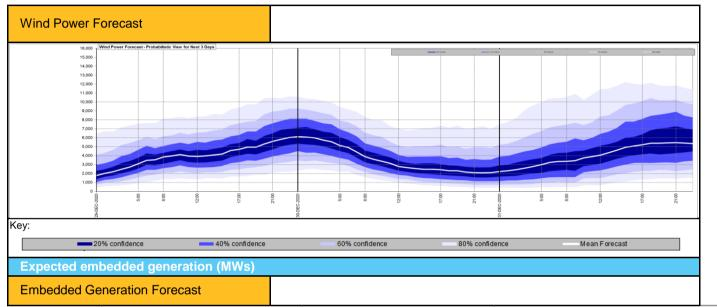
Today's Minimum De-Rated Margin	-1844 (SP 37)	
System Warnings	None	
Current BMU Largest Loss Risk	Generation	1260 MW
	Demand	560 MW




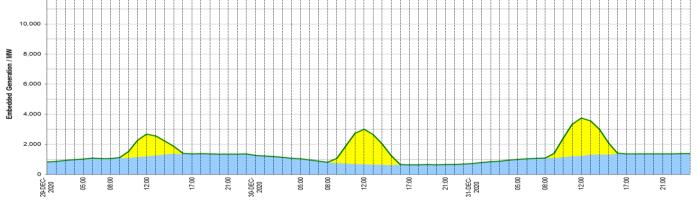
Yesterday's Market Summary	
Cash out price (Max)	£142.66/MWh (SP 34-37)
Cash Out Price (Min)	£32.11/MWh (SP 15-19)
Peak Demand Yesterday	42,198 MW

nationalgridESO UNRESTRICTED

Interconnectors Net Transfer Capacity (MWs)			
Today	Import	Export	
Netherlands (BritNed)	0	0	Not available
France (IFA)	2000	2000	Fully available
France (IFA2)	0	0	Commissioning
Belgium (Nemo)	1020	1020	Fully Available
Ireland (EWIC)	500	530	Fully Available
Northern Ireland (MOYLE)	500	500	Fully Available







	0	O server and server
Weather Latest forecast	Source Met Office	Commentary Today:
(Summary)	SEPA Natural Resources Wales	 Wintry showers affecting northern Scotland, Northern Ireland and northwest England, with some longer spells of sleet and snow later. Brighter elsewhere, before rain, sleet and snow affects southern England. Feeling cold for most, but not in the far southwest. Tonight: Rain and sleet clearing away from southeast England. Showers or longer spells of rain and sleet across north and northwest and turning to snow over hills. Dry and cold elsewhere.
General Weather Concerns	Met Office Weather	Weather Warnings:
e.g. wind, rain, snow, flooding, GB Weather Warnings	Warnings SEPA Natural Resources Wales	 Yellow warning of snow Areas affected: Grampian Highlands & Eilean Siar Northern Ireland Strathclyde Yellow warning of ice Areas affected: Grampian Highlands & Eilean Siar Northern Ireland Strathclyde Yellow warning of snow East of England London & South East England South West England Wales Central, Tayside & Fife East Midlands Grampian Highlands & Eilean Siar London & South East England North East England North West England SW Scotland, Lothian Borders South West England North West England SW Scotland, Lothian Borders South West England Strathclyde Wales West Midlands Yorkshire & Humber Yellow warning of ice North West England Wales West Midlands East of England London & South East England South West England Wales
		UK Flood Warnings:
		54 Flood Warnings issued for England
		0 Flood Warnings issued for Scotland
		2 Flood Warnings issued for Wales

Contains public sector information licensed under the Open Government Licence v1.0

Further Information		
BM Reports	https://www.bmreports.com	
System Balancing Reports	https://www.nationalgrideso.com/balancing-data/system-balancing-reports	
Forecast Volumes and Costs	https://www.nationalgrideso.com/balancing-data/forecast-volumes-and-costs	
NGESO Insights	https://www.nationalgrideso.com/insights	